

TERRCAE FLOOR PLAN

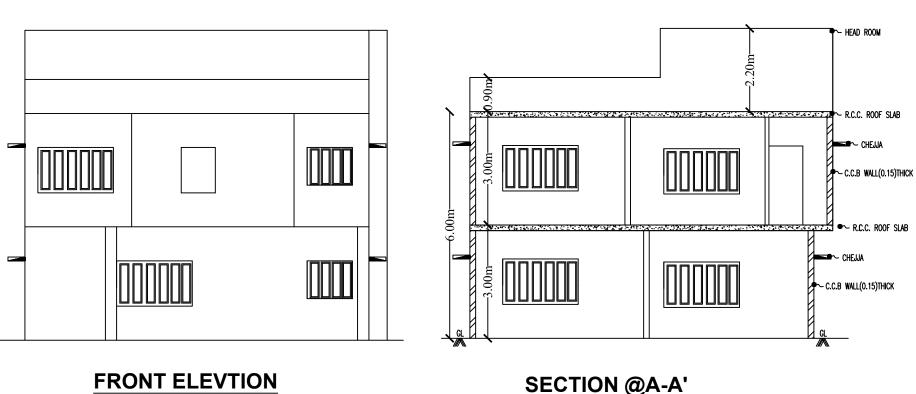
CROSS SECTION OF RAIN WATER
1.00M DIA PERCOLATION WELL

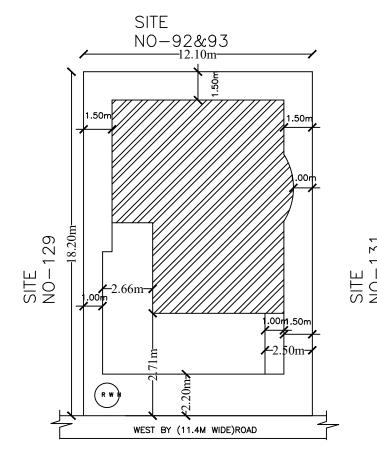
Bore well
Percolition well 1.00m dia

DETAILS OF RAIN WATER HARVESTING STRUCTURES

GROUND FLOOR PLAN

WEST BY (11.4M WIDE)ROAD





SITE PLAN (SCALE 1:200)

Block USE/SUBUSE Details

Block Name	Block Use	Block SubUse	Block Structure	Block Land Use Category
A (B)	Residential	Apartment	Bldg upto 11.5 mt. Ht.	R

Block :A (B)									
Floor Name	Total Built Up Area (Sq.mt.)	Deductions (A	rea in Sq.mt.)	Proposed FAR Area (Sq.mt.)	Total FAR Area (Sq.mt.)	Tnmt (No.)			
	Alea (Sq.IIII.)	StairCase	Parking	Resi.	(Sq.IIII.)	00			
Terrace Floor	15.86	15.86	0.00	0.00	0.00	00			
First Floor	111.82	0.00	0.00	111.82	111.82	00			
Ground Floor	133.91	0.00	40.36	93.55	93.55	01			
Total:	261.59	15.86	40.36	205.37	205.37	01			
Total Number of Same Blocks	1								

40.36

205.37

l	UnitBUA Table for Block :A (B)									
l	FLOOR	Name	UnitBUA Type	UnitBUA Area	Carpet Area	No. of Rooms	No. of Tenement			
	GROUND FLOOR PLAN	SPLIT 1	FLAT	205.37	205.37	6	1			
	FIRST FLOOR PLAN	SPLIT 1	FLAT	0.00	0.00	9	0			
l	Total:	-	-	205.37	205.37	15	1			

15.86

Required Parking(Table 7a)

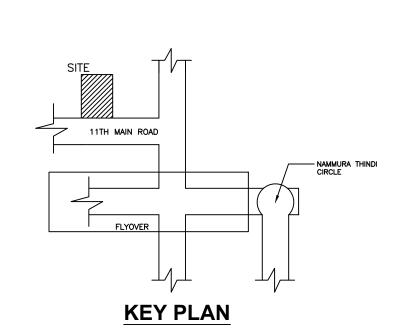
Block	Туре	Cubling	SubUse Area		Units		Car		
Name	туре	Subose	(Sq.mt.)	Reqd.	Prop.	Reqd./Unit	Reqd.	Prop.	
A (B)	Residential	Apartment	50 - 225	1	-	1	1	-	
	Total :		-	-	-	-	1	2	
7 (5)	Total :	/ paramone	-	-	-	-	1		

Parking Check (Table 7b)

Vehicle Type	K	eqa.	Achieved			
verlicie Type	No.	Area (Sq.mt.)	No.	Area (Sq.mt.)		
Car	1	13.75	2	27.50		
Total Car	1	13.75	2	27.50		
TwoWheeler	-	13.75	0	0.00		
Other Parking	-	-	-	12.86		
Total		27.50		40.36		

FAR &Tenement Details

	Block	No. of Same Bldg	Total Built Up Area (Sq.mt.)	(Sq.iii.) Area (Sq.mt.)		Tnmt (No.)		
l				StairCase	Parking	Resi.		
	A (B)	1	261.59	15.86	40.36	205.37	205.37	01
l	Grand Total:	1	261 50	15.86	40.36	205 37	205 37	1.00



Approval Condition:

This Plan Sanction is issued subject to the following conditions:

1. Sanction is accorded for the Residential Building at 130 , NAGARABHAVI, 2ND STAGE, 9TH BLOCK, Bangalore.

a).Consist of 1Ground + 1 only.

2. Sanction is accorded for Residential use only. The use of the building shall not be deviated to any

3.40.36 area reserved for car parking shall not be converted for any other purpose. 4.Development charges towards increasing the capacity of water supply, sanitary and power main has to be paid to BWSSB and BESCOM if any.

5. Necessary ducts for running telephone cables, cubicles at ground level for postal services & space for dumping garbage within the premises shall be provided. 6. The applicant shall INSURE all workmen involved in the construction work against any accident

/ untoward incidents arising during the time of construction.

7. The applicant shall not stock any building materials / debris on footpath or on roads or on drains. The debris shall be removed and transported to near by dumping yard. 8. The applicant shall maintain during construction such barricading as considered necessary to

prevent dust, debris & other materials endangering the safety of people / structures etc. in

& around the site. 9. The applicant shall plant at least two trees in the premises.

10.Permission shall be obtained from forest department for cutting trees before the commencement

11.License and approved plans shall be posted in a conspicuous place of the licensed premises. The building license and the copies of sanctioned plans with specifications shall be mounted on a frame and displayed and they shall be made available during inspections.

12.If any owner / builder contravenes the provisions of Building Bye-laws and rules in force, the Architect / Engineer / Supervisor will be informed by the Authority in the first instance, warned in the second instance and cancel the registration if the same is repeated for the third time. 13. Technical personnel, applicant or owner as the case may be shall strictly adhere to the duties and responsibilities specified in Schedule - IV (Bye-law No. 3.6) under sub section IV-8 (e) to (k). 14. The building shall be constructed under the supervision of a registered structural engineer.

15.On completion of foundation or footings before erection of walls on the foundation and in the case of columnar structure before erecting the columns "COMMENCEMENT CERTIFICATE" shall be obtained. 16. Drinking water supplied by BWSSB should not be used for the construction activity of the building. 17. The applicant shall ensure that the Rain Water Harvesting Structures are provided & maintained in good repair for storage of water for non potable purposes or recharge of ground water at all times having a minimum total capacity mentioned in the Bye-law 32(a).

18. If any owner / builder contravenes the provisions of Building Bye-laws and rules in force, the authority will inform the same to the concerned registered Architect / Engineers / Supervisor in the first instance, warn in the second instance and cancel the registration of the professional if the same is repeated for the third time.

19. The Builder / Contractor / Professional responsible for supervision of work shall not shall not materially and structurally deviate the construction from the sanctioned plan, without previous approval of the authority. They shall explain to the owner s about the risk involved in contravention of the provisions of the Act, Rules, Bye-laws, Zoning Regulations, Standing Orders and Policy Orders of the BBMP.

20.In case of any false information, misrepresentation of facts, or pending court cases, the plan sanction is deemed cancelled.

Special Condition as per Labour Department of Government of Karnataka vide ADDENDUM (HosadaagiHoodike) Letter No. LD/95/LET/2013, dated: 01-04-2013:

1.Registration of

Applicant / Builder / Owner / Contractor and the construction workers working in the construction site with the "Karnataka Building and Other Construction workers Welfare Board"should be strictly adhered to

2.The Applicant / Builder / Owner / Contractor should submit the Registration of establishment and list of construction workers engaged at the time of issue of Commencement Certificate. A copy of the same shall also be submitted to the concerned local Engineer in order to inspect the establishment and ensure the registration of establishment and workers working at construction site or work place. 3. The Applicant / Builder / Owner / Contractor shall also inform the changes if any of the list of

4.At any point of time No Applicant / Builder / Owner / Contractor shall engage a construction worker in his site or work place who is not registered with the "Karnataka Building and Other Construction workers Welfare Board".

1.Accommodation shall be provided for setting up of schools for imparting education to the children o f construction workers in the labour camps / construction sites.

2.List of children of workers shall be furnished by the builder / contractor to the Labour Department which is mandatory.

3. Employment of child labour in the construction activities strictly prohibited. 4. Obtaining NOC from the Labour Department before commencing the construction work is a must. 5.BBMP will not be responsible for any dispute that may arise in respect of property in question. 6.In case if the documents submitted in respect of property in question is found to be false or fabricated, the plan sanctioned stands cancelled automatically and legal action will be initiated.

The plans are approved in accordance with the acceptance for approval by the Assistant Director of town planning (RR NAGAR) on date:04/05/2019 vide lp number: BBMP/Ad.Com./RJH/0083/19-20 to terms and conditions laid down along with this building plan approval.

Validity of this approval is two years from the date of issue.

ASSISTANT DIRECTOR OF TOWN PLANNING (RR NAGAR)

BHRUHAT BENGALURU MAHANAGARA PALIKE

COLOR INDEX

PLOT BOUNDARY ABUTTING ROAD PROPOSED WORK (COVERAGE AREA) EXISTING (To be retained)

EXISTING (To be demolished)

VERSION NO.: 1.0.9

ADEA CTATEMENT (DDMD)	VERSION NO.: 1.0.9			
AREA STATEMENT (BBMP)	VERSION DATE: 01/11/2018			
PROJECT DETAIL:				
Authority: BBMP	Plot Use: Residential			
Inward_No: BBMP/Ad.Com./RJH/0083/19-20	Plot SubUse: Plotted Resi development			
Application Type: Suvarna Parvangi	Land Use Zone: Residential (Main)			
Proposal Type: Building Permission	Plot/Sub Plot No.: 130			
Nature of Sanction: New	Khata No. (As per Khata Extract): 130			
Location: Ring-II	Locality / Street of the property: NAGARABHA	VI,2ND STAGE,9TH BLOCK		
AREA DETAILS:		SQ.MT.		
AREA OF PLOT (Minimum)	(A)	220.22		
NET AREA OF PLOT	(A-Deductions)	220.22		
COVERAGE CHECK				
Permissible Coverage area (75	165.17			
Proposed Coverage Area (60.8	133.90			
Achieved Net coverage area (6	133.90			
Balance coverage area left (14	.2 %)	31.27		
FAR CHECK				
Permissible F.A.R. as per zonir		385.39		
Additional F.A.R within Ring I a	` ' '	0.00		
Allowable TDR Area (60% of P	,	0.00		
Allowable max. F.A.R Plot with	n 150 Mt radius of Metro station (-)	0.00		
Total Perm. FAR area (1.75)		385.39		
Residential FAR (100.00%)		205.37		
Proposed FAR Area	205.37			
Achieved Net FAR Area (0.93	205.37			
Balance FAR Area (0.82)	180.02			
BUILT UP AREA CHECK				
Proposed BuiltUp Area				
Achieved BuiltUp Area		261.59		

Approval Date: 05/04/2019 1:13:06 PM

Payment Details

Sr No.	Challan Number	Receipt Number	Amount (INR)	Payment Mode	Transaction Number	Payment Date	Remark
1	BBMP/1024/CH/19-20	BBMP/1024/CH/19-20	1177	Online	8362045705	04/26/2019 2:54:04 PM	-
	No.	Head			Amount (INR)	Remark	
	1	Scrutiny Fee			1177	-	
					•		


OWNER / GPA HOLDER'S SIGNATURE

OWNER'S ADDRESS WITH ID NUMBER & CONTACT NUMBER: S.DURAIRAJ NAGARABHAVI,2ND STAGE,9TH BLOCK NAGARABHAVI,2ND STAGE,9TH BLOCK



ARCHITECT/ENGINEER /SUPERVISOR 'S SIGNATURE

manu s s #77,srinagar,bangalore E-4182/2016-17



PROJECT TITLE : THE PLAN OF THE PROPOSED residential RESIDENTIAL BUILDING AT,

> SITE NO- 130, NAGARABHAVI, 2ND STAGE, 9TH BLOCK, BANGALORE, WARD NO-130.

DRAWING TITLE: 26-04-2019 02-49-13\$_\$DURAI RAJ

SHEET NO: 1